

#### Day Ride to Capay Valley Lunch at Road Trip Bar & Grill Friday June 24<sup>th</sup>

We are leading a ride to Capay Valley on Friday June 24th. If you would like to join us, have a fun lunch and get a close-up view of Capay Valley, bring your sports car and come along. We will leave from Orchard Creek at noon for a mid-afternoon lunch.

To Sign Up Send an Email to Tom Breckon (Email Address is in the Roster)

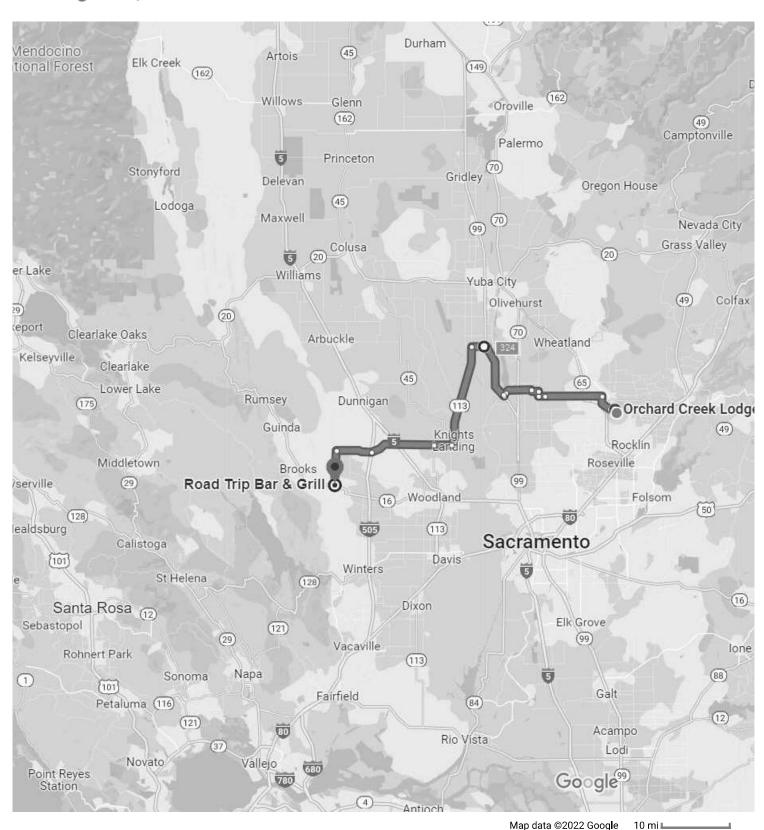
We will have lunch at the Road Trip Bar & Grill in Capay on their outdoor patio. This restaurant is wonderful. We passed by numerous times but tried it only after Dan recommended it. What a surprise! Despite its unassuming exterior, the inside is country-western motif, bright, clean and fun. The service was great. It has a fairly large menu to choose from, and the food is good. It has 4 ½ stars on both Yelp and TripAdvisor. Wish we tried it sooner!

This year we will shorten the trip a little. We will go to Capay through Knights Landing (about 1 hour 20 min). After lunch, members will have the choice to return home, or follow the Breckons for a one hour round-trip through Capay Valley. (We will do a trip through Sutter Buttes another time.)

Our leaders will be the Breckons, Dan Roberts, the Millers, Jeanne Cervantes and Wood McCann. With four cars leading we can take quite a large group.

#### Hope to see you then!



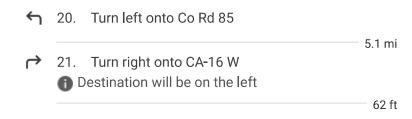


Orchard Creek Lodge 965 Orchard Creek Ln, Lincoln, CA 95648

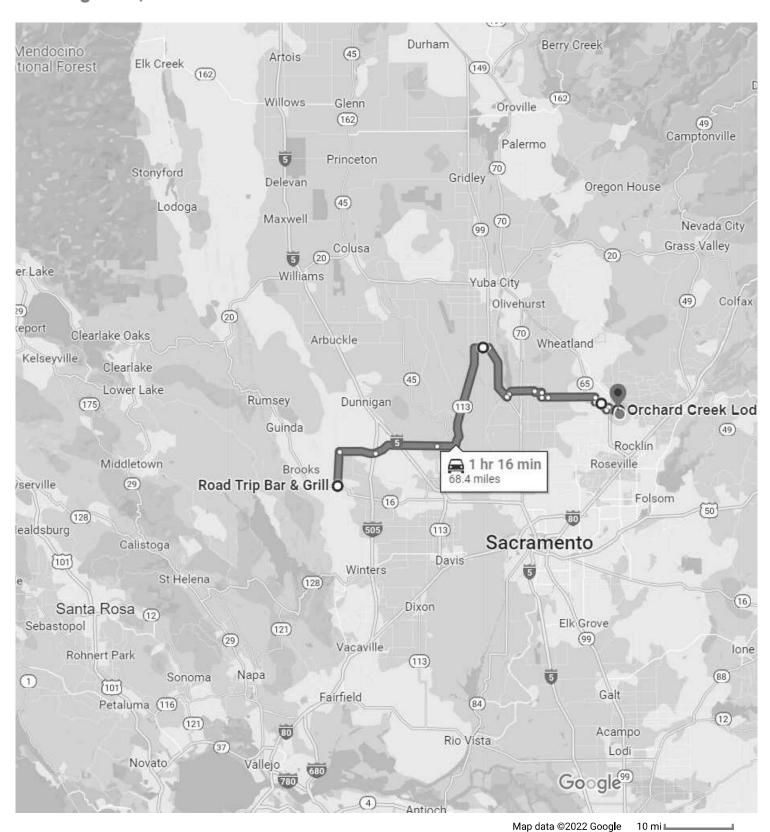
### Start out by turning left out of the parking lot.

# Take Nicolaus Rd, CA-99 N, CA-113 S, Co Hwy E10, $\dots$ and Co Rd 85 to CA-16 W in Capay

		11 01 1 m capa)	<b>-</b>
$\leftarrow$	4.	Turn left onto Del Webb Blvd	
$\rightarrow$	5.	Turn right onto E Joiner Pkwy	0.8 mi
←	6.	Use the left 2 lanes to turn left onto Nicolaus	2.6 mi Rd
<b>↑</b>	7.	Continue onto Marcum Rd	8.4 mi
$\rightarrow$	8.	Turn right onto Pleasant Grove Rd	1.0 mi
$\leftarrow$	9.	Turn left onto Nicolaus Ave	0.8 mi
←	10.	Turn left to stay on Nicolaus Ave	1.2 mi
<b>↑</b>	11.	Continue onto Garden Hwy	3.9 mi
$\leftarrow$	12.	Turn left just before CA-99	0.4 mi
*	13.	Turn right to merge onto CA-99 North	0.3 mi
r	14.	Exit Right - Sign says 113S Woodland	7.9 mi
←	15.	Turn left over the overpass to Tudor Road	3 mi
<b>↑</b>	16.	Continue onto CA-113 S	2.3 mi
$\rightarrow$	17.	Turn right to stay on CA-113 S	15.2 mi
$\rightarrow$	18.	Turn right onto Co Hwy E10/Co Rd 13 We	2.6 mi are leaving CA-113 here. Look for little blue plaques for
	0		9.7 mi
1	19.	Continue onto Co Rd 14	5.4 mi



Road Trip Bar & Grill 24989 CA-16, Capay, CA 95607



Road Trip Bar & Grill 24989 CA-16, Capay, CA 95607

## Take Co Rd 85, Co Rd 14, Co Hwy E10, CA-113 N, ... and Nicolaus Ave to Orchard Creek Ln in Lincoln

		1 hr 19 min (	58 2 mi)	
<b>↑</b>	1.	1 hr 19 min (68.2 mi) Head east on CA-16 E toward Co Rd 85		
←	2.	Turn left onto Co Rd 85	62 ft	
$\rightarrow$	3.	Turn right onto Co Rd 14	5.1 mi	
<b>↑</b>	4.	Continue onto Co Hwy E10	5.5 mi	
$\leftarrow$	5.	Turn left onto CA-113 N	9.6 mi	
*	<b>Go</b> 6.		19.8 mi	
		Sacramento This is Tudor Road	- 8.3 mi	
P	7.	Take the exit toward Nicolaus		
$\rightarrow$	8.	Turn right onto Garden Hwy	- 0.3 mi	
<b>↑</b>	9. <b>6</b>	Continue onto 1st St/Nicolaus Ave Continue to follow Nicolaus Ave	- 0.6 mi	
$\rightarrow$	10.	Turn right to stay on Nicolaus Ave	3.9 mi	
$\rightarrow$	11.	Turn right onto Pleasant Grove Rd	1.2 mi	
$\leftarrow$	12.	Turn left onto Marcum Rd	0.8 mi	
<b>↑</b>	13.	Continue onto Nicolaus Ave	1.0 mi	
$\rightarrow$	14.	Turn right onto Nelson Ln	6.9 mi	
←	15.	Use the left 2 lanes to turn left onto CA-65	- 0.8 mi S	
1	16.	Take exit 315 for Ferrari Ranch Rd	- 1.9 mi	
←	17.	Turn left onto Ferrari Ranch Rd	- 0.3 mi	
$\rightarrow$	18.	Turn right onto Joiner Pkwy	0.6 mi	
←	19.	Turn left onto Del Webb Blvd	0.8 mi	
			0.8 mi	

Important: If you head home going north on Co Rd 85 through Knights Landing, then follow these printed directions exactly. If you use your naviagation system, it may try to turn you from 113 to 99 early, onto Kirkville Road. This is a very rough road. Don't go there!

			1 min (0.2 mi)
<b>C</b>	20.	Turn right onto Orchard Creek Ln	
$\leftarrow$	21.	Turn left	269 ft
$\rightarrow$	22	Turn right	161 ft
			200 ft
1	23.	Continue straight	
$\leftarrow$	24.	Turn left	30 ft
Ċ			243 ft
$\leftarrow$	25.	Turn left	
			0.0 mi

Orchard Creek Lodge 965 Orchard Creek Ln, Lincoln, CA 95648

These directions are for planning purposes only. You may find that construction projects, traffic, weather, or other events may cause conditions to differ from the map results, and you should plan your route accordingly. You must obey all signs or notices regarding your route.